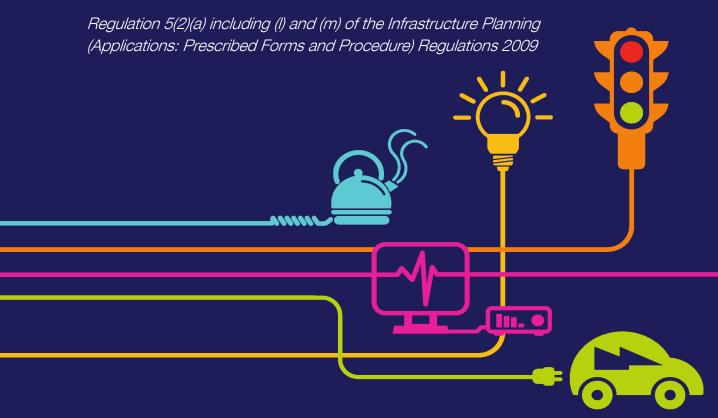
nationalgrid

5.10.2.5

Historic Environment Photographs

Chapter 10 – Appendix 5

National Grid (North Wales Connection Project)



nationalgrid

North Wales Connection Project

Volume 5

Document 5.10.2.5, Appendix 10.5 Historic Environment Photographs

National Grid National Grid House Warwick Technology Park Gallows Hill Warwick CV34 6DA

Final September 2018

Page intentionally blank

Document Control						
Document Properties						
Organisation		Wood Environment & Infrastructure Solutions UK Limited				
Author		Mike Glyde				
Approved by		Simon Atkinson				
Title		Historic Environment Photographs				
Document Reference		Document 5.10.2.5				
Version History						
Date	Version	Status	Description/Changes			
September 2018	Rev A	Final	Final for submission			

Page intentionally blank

Cemaes Mill Grade II Listed Building (LB 5344)



Plate 1a, Cemaes Mill, general view looking south



Plate 1b, Cemaes Mill, looking east from a distance of 850m

Standing Stones Scheduled Ancient Monument (AN030)



Plate 2a, AN030, looking south-east towards Llanfechell



Plate 2b, AN030, looking north-east towards Wylfa Nuclear Power Station

Standing Stone 410 m North of Church Scheduled Ancient Monument (AN080)




Plate 3a, AN080, looking north-east with existing pylon adjacent



Plate 3b, AN080, viewed from the Llanfechell churchyard extension at a distance of approximately 300 $\mbox{\em m}$



Plate 3c, AN080, looking south with existing 400 kV OHL

Llanfechell Conservation Area



Plate 4a, View of Llanfechell Conservation Area from north



Plate 4b, View of Llanfechell Conservation Area from south. Arrow highlights church tower

Church of St Mechell Grade Listed II*Building and Rectory Grade Listed II Building (LB 5383, 5384)



Plate 5a, Church of St Mechell from within churchyard



Plate 5b, Rear view of the Rectory, looking south

Bryn Ddu Grade II Listed Building (LB 25171)



Plate 6a, View of Bryn Ddu looking north



Plate 6b, View from Bryn Ddu along drive

Pen-y-Morwyd Round Barrow Scheduled Ancient Monument (AN110)



Plate 7a, View of Pen-y-Morwyd round barrow looking south



Plate 7b, View from Pen-y-Morwyd round barrow looking north-west towards Llanfechell



Plate 7c, View from Pen-y-Morwyd round barrow looking south-west




Plate 7d, View of Pen-y-Morwyd round barrow from Llanfechell (arrow indicates monument)

Llifad, Carreglefn Scheduled Ancient Monument (AN079)



Plate 8a, View of Lifad from Pen-y-Morwyd Round Barrow

Church of St Peirio Grade II Listed Building (LB 5349)



Plate 9a, Church of St Peirio, looking east



Plate 9b, Church of St Peirio, looking west along avenue of trees that leads to and from the church

Dovecote at Plas Bodewryd Grade II Listed Building (LB 16575)



Plate 10a, Plas Bodewryd Dovecote viewed from the south



Plate 10b, Distant view of Plas Bodewryd Dovecote from the south-west with windfarm behind

Church of St Mary Grade II Listed Building (LB 5348)



Plate 11a, Church of St Mary looking north-west



Plate 11b, Church of St Mary looking north-east



Plate 11c, Church of St Mary; wider setting with existing 400 kV OHL to west

Bodewryd Standing Stone Scheduled Ancient Monument (AN078)



Plate 12a, View of Bodewryd Standing Stone looking north-west with existing 400 kV OHL

Melin Esgob Grade II Listed Building (LB 24834)



Plate 13a, View of Melin Esgob looking south

Maen Chwyf Scheduled Ancient Monument (AN076)



Plate 14a, View of Maen Chwyf looking south

Llys Einion Standing Stone Scheduled Ancient Monument (AN077)



Plate 15a, Llys Einion standing stone looking south-west

Listed buildings in Llandyfrydog; Church of St Tyfrydog Grade II* Listed Building and Ty Mawr (LB 5360, 5362)



Plate 16a Church of St Tyfrydog, looking north-east



Plate 16b, Ty Mawr, looking south-west



Plate 16c, Courtyard running adjacent Ty Mawr

Rectory and agricultural range Grade II Listed Buildings (LB 24840, 24829)



Plate 17a, Rectory and agricultural range, looking north with existing 400 kV OHL



Plate 17b, Rectory and agricultural range, looking north-east with existing 400 kV OHL



Plate 17c, Rectory, looking north



Plate 17d, General view of Rectory and agricultural range, looking east



Plate 17e, General setting of Rectory and agricultural range, looking south-east

Carreg Leidr Scheduled Ancient Monument (AN067)




Plate 18a, Carreg Leidr, Looking west (tall hedgerow since removed)



Plate 18b, view from Carreg Leidr, looking east

Clorach-fawr Grade II Listed Building (LB 24831)



Plate 19a, Clorach-fawr, looking west



Plate 19b, View from Clorach-fawr, looking east.



Plate 19c, View of former water mill at Clorach-fawr, looking north-east

Clorach-bach Grade II Listed Building (LB 24831)



Plate 21a, View of Clorach-back from the east, looking west

Listed buildings in Maenaddwyn; Former Post Office and Ty Newydd Grade II Listed Building (LB 5391, 5392)



Plate 22a, Former Post Office, Maenaddwyn, looking south-west



Plate 22b, Ty Newydd, Maenaddwyn, looking north-west

Church of St Michael Grade II Listed Building (LB 5390)



Plate 23a, Church if St Michael, looing north-west with existing 400 kV OHL



Plate 23b, Church of St Michael, looking south-east

Maen Addwyn Scheduled Ancient Monument (AN069)



Plate 24a, Maen Addwyn Standing stone, looking north-east



Plate 24b, Maen Addwyn Standing stone, looking north showing existing 400 kV OHL and other overhead wires

Llech Golman Scheduled Ancient Monument (AN070)



Plate 25a, Llech Golman standing stone, looking north-east



Plate 25b, View from Llech Golman, looking south-east

Melin Llidiart Grade II Listed Building (LB 5389)



Plate 26a. View of Melin Lidiart, looking south



Plate 26b, Setting view of Melin Lidiart, looking south

Hendre Howell Grade II Listed Building (LB 5338)



Plate 27a, View of Hendre Howell, looking west



Plate 27b, View from Hendre Howell, looking east

Hirdre-Faig Standing Stone Scheduled Ancient Monument (AN155)



Plate 28a, View of Hirdre-Faig Standing Stone, looking north-east



Plate 28a, View of Hirdre-Faig Standing Stone, looking south-east

Anglesey Column Grade II Listed Building (LB 5432)



Plate 29a, View of Anglesey Column, looking north-east from road at a distance of 1.3 km

Statue of Nelson on shore of Menai Strait Grade II Listed Building (LB 5491)



Plate 32a, View of Statue of Nelson, looking south

Church of St. Mary, Llanfairpwll Grade II Listed Building (LB 19659)




Plate 33a, View of Church of St. Mary, looking east

Hen Felin Grade II Listed Building (LB 19658)



Plate 34a, View of Hen Felin and quayside setting, looking east

Britannia Tubular Bridge Grade II Listed Building (LB 5488, 3674)



Plate 35a, View of Britannia Bridge, looking south-east

Llwyn-onn Farm Grade II Listed Building (LB 19750)



Plate 36a, View of Llwyn-onn farm, looking north

Bryn Celli Ddu Chambered Tomb Scheduled Ancient Monument (AN002)



Plate 37b, View of Bryn Celli Ddu and setting from 400 m to the south



Plate 37a, View of Bryn Celli Ddu and setting from south (top) and east (bottom)



Tyddyn-Bach Standing Stone Scheduled Ancient Monument (AN084)



Plate 38a, View of Tyddyn-Bach standing stone from west



Plate 38b, View from Tyddyn-Bach standing stone towards Bryn Celli Ddu chambered tomb with the rock outcrop perfectly masking it from view

Bryn-Celli-Ddu Standing Stone Scheduled Ancient Monument (AN085)



Plate 39a, View of Bryn Celli Ddu standing stone from south (looking north-east showing view to the chambered tomb)



Plate 39b, View of Bryn Celli Ddu standing stone from south (looking north showing visibility to the rock outcrop)



Plate 39c, View of Bryn Celli Ddu standing stone from north-west showing general setting

Plas Newydd Grade I Registered Park and Garden (RPG GD48)



Plate 40a, Mediterranean style formal garden within Plas Newydd



Plate 40b, Woodland walk within Plas Newydd

Plas Newydd Grade I Listed Building (LB 5462)



Plate 41a, East facing front of Plas Newydd, from north



Plate 41b, View from east front of Plas Newydd towards Fodol THH/CSEC

Listed buildings at entrance to Plas Newydd; Grand Lodge of Plas Newydd, with Entrance Archways, Grade II Listed Buildings (LB 5458, 5457)



Plate 42a, View of Grand Lodge of Plas Newydd, looking south



Plate 42b, Setting view of Grand Lodge of Plas Newydd, looking south

Aberbraint Grade II*Listed Building (LB 5430) and Aberbraint Lodge Grade II Listed Building (LB 5468)



Plate 43a, View of Aberbraint looking south-west from road

Pen yr Allt Grade II Listed Building (LB 5465)



Plate 44a, View of Pen yr Allt looking south-west from road

1-3 Tyddyn Pwyth Grade II Listed Building (LB 5466,19670 & 19761)



Plate 30a, General view of 1-3 Tyddyn Pwyth, looking north-west

1-2 Victoria Cottages Grade II Listed Buildings (LB 5467, 19672)



Plate 31a, View of Victoria Cottages, looking west



Plate 31b, View of Victoria Cottages, looking east

Church of St. Edwen Grade II Listed Building (LB 19743)



Plate 45a, View of Church of St. Edwen, looking south



Plate 45b, View of churchyard gate at footpath leading to Plas Newydd, looking south

Plas Coch Grade II*Listed Building (LB 19736)



Plate 46a, View of Plas Coch, looking south

The Old Cutter Grade II Listed Building (LB 19735)



Plate 47a, View of The Old Cutter, looking west, showing its quayside location

Castell Gwylan Grade II Listed Building (LB 19744)



Plate 48a, View of Castell Gwylan from the north showing its location and setting overlooking the Menai Strait

Vaynol Park Grade I Registered Park and Garden (RPG GD52)



Plate 49a, Panorama view of Vaynol Park, looking east from in front of Vaynol Hall

Vaynol Old Hall Grade I Listed Building and Walls to inner and outer gardens Grade II Listed Building (LB 4166, 18924)



Plate 50a, Vaynol old Hall

Vaynol Hall Grade I Listed Building (LB 4173)



Plate 51a Vaynol Hall, looking south

Boundary Wall to Vaynol Park, Main Entrance and Grand Lodge Grade II Listed Buildings (LB 4199, 4200, 18910, 18344)



Plate 51a Vaynol Hall Main Entrance and Boundary wall, looking west (top)



Plate 51b, View from Vaynol Hall Main Entrance looking west (bottom)

Fodol Ganol Enclosed Hut Group Scheduled Ancient Monument (CN175)



Plate 53a, View across inside of Enclosure



Plate 53b, View looking north at Fodol Ganol Enclosed Hut Group showing overgrown nature of asset

Coed Nant-y-garth, standing stone Scheduled Ancient Monument (CN375)



Plate 54a, View of Coed Nant-y-garth standing stone looking north towards proposed Ty Fodol THH/CSEC



Plate 54b, View of Coed Nant-y-garth standing stone long south-east showing hill top position and screening by woodland belt

Gors y Brithdir Enclosed Hut Group and Ancient Fields Scheduled Ancient Monument (CN203)



Plate 55a, View across Gors y Brithdir looking north-west showing existing OHL and development around Bangor

Ty'n Llwyn Farm and farm buildings Grade II Listed Buildings (LB 83283, 83284, 83281, 83282, 83169, 83280, 83170, 83279, 83285)



Plate 56a, View across Ty'n Llwyn farm looking south

Page intentionally blank